

Alaska Department of Transportation & Public Facilities

Associated General Contractors of Alaska

April 14, 2022

Our mission is to Keep Alaska Moving through service and infrastructure.

Work Zone Safety

April 11-15, 2022 is National Work Zone Awareness Week

Safety is crucial, and we work hard to minimize risks in Alaska's work zones. Even so, Alaska averages over 120 work zone related crashes each year.

National statistics:

- 842 people were killed in 762 work zone crashes in 2019. 17% percent of those fatalities were work zone workers.
- In 2015, a work zone crash occurred every 5.4 seconds.
- 70 work zone crashes occurred each day resulting in at least one injury



Strengthen Our Safety Culture



Safety is one of our Core Values

Safety Minutes – Make them meaningful

Training – Safety Hub

PPE – Personal Protective Equipment

> Don't learn safety rules by accident.

> > Flagging on the Denali Park Road. Photo by Kevin Maxwell, Alaska DOT&PF

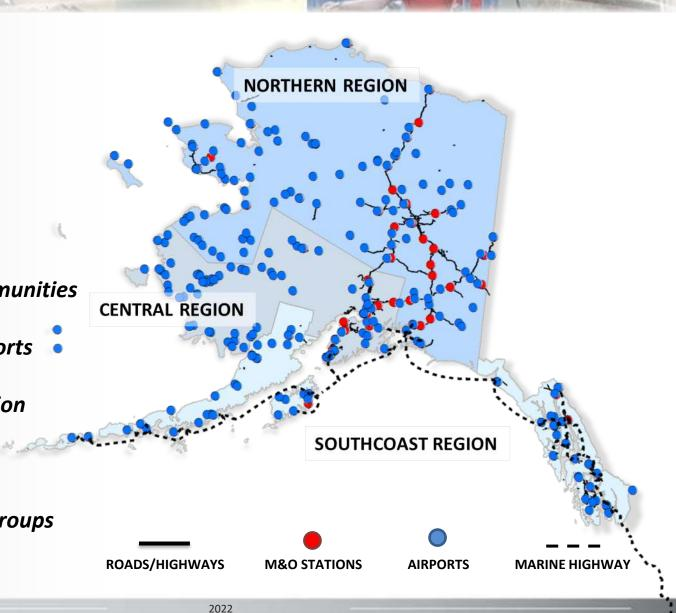
DOT&PF Regions



- High Seismic Activity
- 6 Distinct Climate Zones
- Widespread and Varied Population Areas
- Working with Rural Communities
- Multi-modal Transportation
- Ice Roads



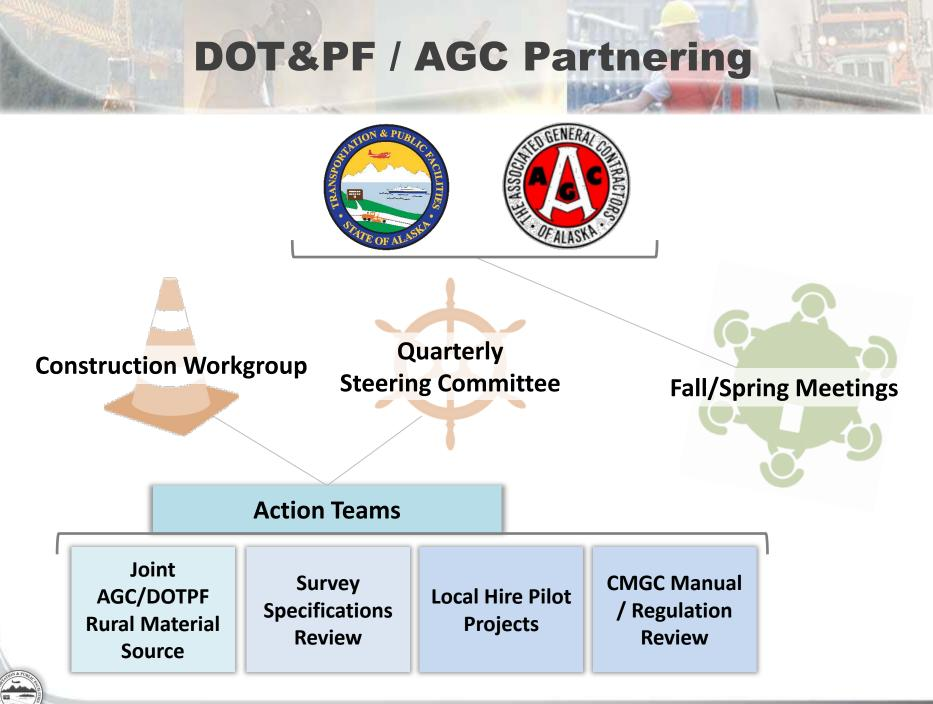




DOT&PF impacts nearly every Alaskan, every day through roads, airports, ferries, and more.

5,638 center **74** DOT&PF 237 Rural line miles / 9 Active 16 Harbors, staffed Airports, 11,756 lane 1 set of Ferries, Maintenance 2 International miles of 33 Ports of Call **Breakwaters** Stations* Airports roads/highways 839 Public 2.5 mile Anton 7,371 pieces of 839 DOT&PF **Facilities** owned bridges state 9 Weigh Anderson maintained, 3 DOT&PF equipment & **Stations** Memorial inclusive of 731 owned tunnels vehicles Tunnel **DOT&PF** owned Approximately 3,386* permanent full-time, part-\$12.6B in time and non-permanent employees transportation in 8 labor unions in 83 locations* assets* *2021 Information Hurricane Gulch bridge surrounded by the beauty of Alaskan gold. Photo by Briana Bockhorst, Alaska DOT&PF

2022



Capital Budget

Safety:

Acta

- \$11M passing lanes on Alaska Hwy.
- \$30M passing lanes on Richardson Hwy.
- \$23.5M improvements to Sterling Hwy.
 Safety Corridor MP 45-58

Economic Development:

- \$120M Airport improvements throughout our state
- \$10M Ferry Boat funds
- \$45M Bridge funds

Resiliency:

- \$17.9M PROTECT grants
- \$2M Ice Roads and Seasonal Trails
- \$25M Community Transportation Program funds



2021 ASCE Report Card

Acres 1



Our New 2022 Survey is Open!

Here's another chance for the public to weigh in on the future of transportation in Alaska!

Survey deadline has been EXTENDED to April 22, 2022.

Access the survey by scanning the QR code with your smart phone OR visit <u>https://arcg.is/1G4WPD1</u>



Results for 2021 survey can be viewed at: dot.alaska.gov/infrastruc tureact/results.shtml

IIJA Overview for Alaska



- 38% more formula funds for Alaska (mostly in NHPP/NHS funding)
- Expanded eligibilities in some of the existing programs
 - E.g., STPG funding eligibilities extended to tourism, ice roads, etc.
 - Ice Road maintenance

- Two new formula funded programs
 - Protect (climate resiliency related)
 - Carbon Reduction (air quality related)
- Ample opportunity for those willing to put in the work to secure additional discretionary grants!

8 Apportioned Programs (including 2 new)





IIJA: What we know/don't know

- New projects coming in through IIJA discretionary grant avenues will be amended into the STIP
 - The Tentative Advertising Schedule will not be affected – we will still only put projects on the TAS once we are very certain of funding and delivery
- Currently the DOT&PF has S&O over federal Title 23 funds and has to be involved with Title 23 funding. IIJA discretionary grants will be direct recipients
- Office of Infrastructure within state government to help with grant coordination





Surface Transportation Discretionary Grants

- Nationally Significant Freight & Highway Projects (Formerly INFRA) \$4.8B
- Rural Surface Transportation Grants
- MEGA Grants
- PROTECT Resiliency formula funding @\$7.3B and discretionary grants @\$1.4B
- National Infrastructure @\$10-15B
- RAISE @\$7.5B
- National Culvert Grant Program @\$4B
- Rail Crossing Hazard Elimination @\$3B
- Electric & Low-Emitting Ferry Grants @\$250M
- Ferry Service for Rural Communities @\$1B
- Nationally Significant Federal and Tribal



Aviation Infrastructure & Terminal Provisions

Aviation Infrastructure Grants \$15B to remain eligible until September 2030

Aviation Terminal Program \$5B to remain eligible until September 2030





Communicating with AGC on...

Supply Chain

"Buy America" & "Buy American"

AASHTOWare Project



AASHTOWare 2021 by the Numbers...



5636 Payrolls

499 New Users

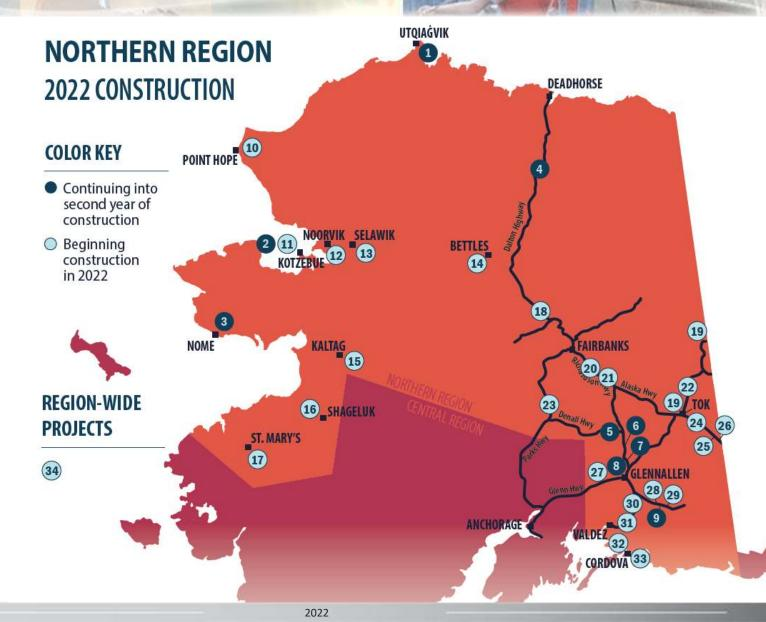
490 New Vendors

Northern Region by the Numbers...

61 PROJECTS \$241 MILLION 17 COMMUNITIES 90% FEDERAL FUNDS

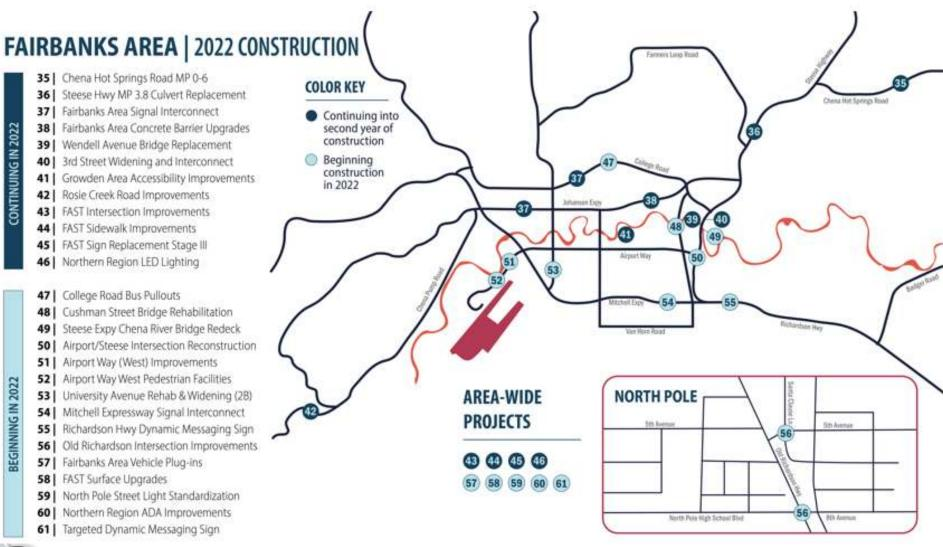
Northern Region 2022 Construction

Actual in



18

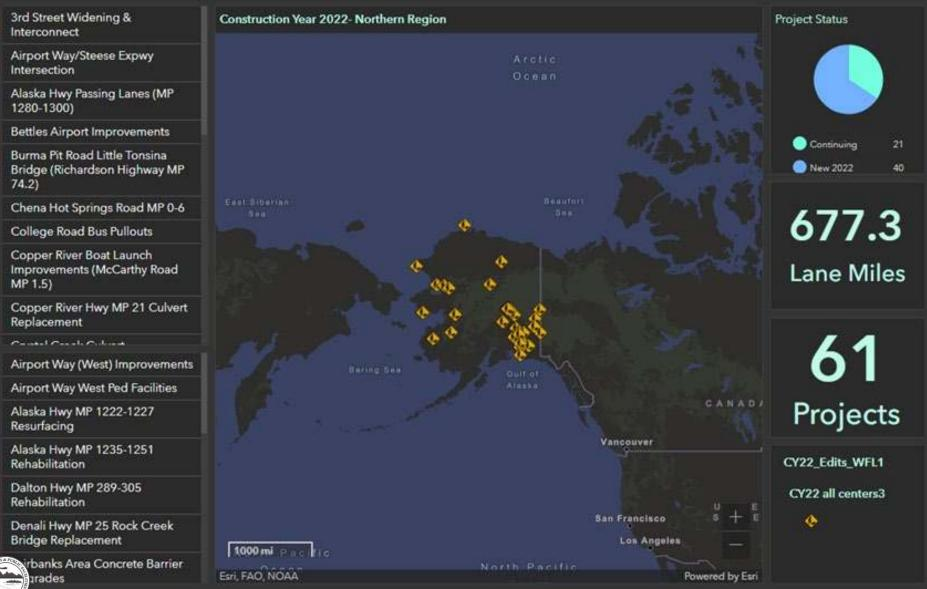
Northern Region 2022 Construction





dot.alaska.gov/nreg

Acres 1



Northern Region – Advertising in April

Selawik Barge Richardson Hwy MP 40-51 Brevig Mission Airport FAST Surface Upgrades Dalton 0-9 Reconstruction

Actal.



Southcoast Region by the numbers...

31 PROJECTS

\$110 MILLION

11 COMMUNITIES

90% FEDERAL FUNDS

Southcoast Region 2022 Construction



COLD BAY: AIRPORT CHEMICAL SRE BUILDING GUSTAVUS: AIRPORT GATE IMPROVEMENTS HAINES: HIGHWAY RECONSTRUCTION PHASE 2, MP 12.2-20.0 JUNEAU: AUKE BAY FERRY TERMINAL BUILDING IMPROVEMENTS JUNEAU: DOUGLAS HIGHWAY RESURFACE AND SIDEWALK REPAIRS, STAGE 2 JUNEAU: DOWNTOWN PREVENTATIVE MAINTENANCE PAVING, TRAM TO ROCK DUMP JUNEAU: BOAN/YANDUKIN INTERSECTION HSIP IMPROVEMENTS JUNEAU: GLACIER HIGHWAY IMPROVEMENTS (LEMON CREEK) JUNEAU: GLACIER HIGHWAY IMPROVEMENTS (LEMON CREEK) JUNEAU: SOUTH DOUGLAS RETAINING WALL (NON-NHS SLOPE STABILIZATION) KETCHIKAN: FERRY TERMINAL IMPROVEMENTS, BERTH 3 KETCHIKAN: GRAVINA FERRY LAYUP AND FREIGHT FACILITIES KETCHIKAN: HERRING COVE BRIDGE IMPROVEMENT, CMGC

KETCHIKAN: KETCHIKAN TO SHELTER COVE ROAD, STAGE 3

Merida.

 KETCHIKAN: STEDMAN AND DEERMOUNT INTERSECTION AND SAFETY IMPROVEMENTS

 METLAKATLA: SEAPLANE FACILITY REPLACEMENT

 PRINCE OF WALES: HOLLIS HIGHWAY GUARDRAIL SAFETY IMPROVEMENTS

 SITKA: HALIBUT POINT ROAD AND PETERSON AVENUE INTERSECTION SAFETY IMPROVEMENTS

 SITKA: KATLIAN BAY ROAD

 SITKA: SAWMILL CREEK RESURFACING AND PEDESTRIAN IMPROVEMENTS

KETCHIKAN: REVILLA/GRAVINA NEW AND REFURBISH FERRY BERTHS AND UPLAND IMPROVEMENTS

- SKAGWAY: STATE STREET PAVEMENT REHAB
- ST PAUL: AIRPORT VISUAL AID REPLACEMENT
- YAKUTAT: AIRPORT VISUAL AID BEACON

Central Region 2022 Construction

2

5

6

8

9

12

15

ANCHORAGE

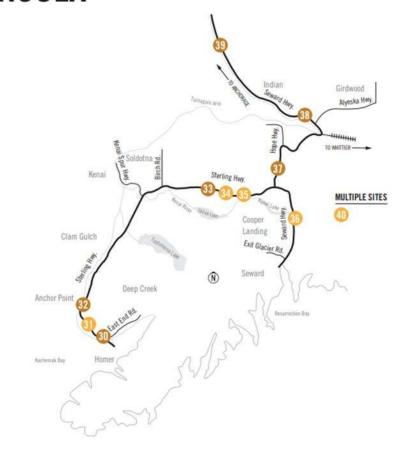


AMATS: REEVE BOULEVARD, 5TH AVENUE to POST ROAD PAVEMENT PRESERVATION AMATS: AIRPORT HEIGHTS, DEBARR ROAD to GLENN HIGHWAY PAVEMENT PRESERVATION HSIP: A STREET, MIDTOWN COUPLET OVERHEAD SIGNAL INDICATION U/G A STREET, NORTHERN LIGHTS BOULEVARD to 40TH AVENUE PAVEMENT PRESERVATION MINNESOTA DRIVE, TUDOR ROAD to 15TH AVENUE, PAVEMENT PRESERVATION HSIP: C STREET, TUDOR ROAD and DIMOND BOULEVARD INTERSECTIONS DOWLING ROAD and SEWARD HIGHWAY INTERCHANGE RECONSTRUCTION OLD SEWARD HIGHWAY, DIMOND BOULEVARD to DOWLING ROAD PAVEMENT PRESERVATION AMATS: O'MALLEY ROAD RECONSTRUCTION, LIVINGSTON STREET to HILLSIDE DRIVE, PHASE II AMATS: CHUGACH FOOTHILLS CONNECTOR, PHASE II MULDOON ROAD, DEBARR ROAD to EAST 36TH AVENUE, PAVEMENT PRESERVATION BONIFACE PARKWAY, TUDOR ROAD to JBER GATE, PAVEMENT PRESERVATION ANCHORAGE AREA DRAINAGE IMPROVEMENTS FY 2019 AMATS: ANCHORAGE AREA PATHWAY and TRAIL PAVEMENT REPLACEMENT HSIP: ANCHORAGE PEDESTRIAN LIGHTING

Central Region 2022 Construction

KENAI PENINSULA

N



0	HOMER, EAST HILL ROAD PAVEMENT PRESERVATION
D	HOMER, WEST HILL ROAD PAVEMENT PRESERVATION
2	OLD STERLING HIGHWAY, ANCHOR RIVER BRIDGE REPLACEMENT
3	STERLING HIGHWAY MP 45 to 60, SUNRISE LAKE ROAD to SKILAK LAKE ROAD RECONSTRUCTION
4	STERLING HIGHWAY MP 45 to 60, SUNRISE LAKE ROAD to SKILAK LAKE ROAD RECONSTRUCTION, PIONEER ROAD PACKAGE (CM/GC)
5	STERLING HIGHWAY MP 45 to 60, SUNRISE LAKE ROAD to SKILAK LAKE ROAD RECONSTRUCTION, STAGE 3 and 4 GRADING and DRAINAGE, EARLY WORK PACKAGE (CM/GC)
6	SEWARD HIGHWAY MP 17 to 22.5 REHABILITATION
17	HSIP: SEWARD HIGHWAY PASSING LANES MP 37 to 52 and SEWARD HIGHWAY PAVEMENT PRESERVATION MP 36 to 48
8	SEWARD HIGHWAY, MP 75 to 90, INGRAM CREEK to ALYESK HIGHWAY and BRIDGE REHABILITATION, PHASE II and PORTAGE CURVE MULTIMODAL CONNECTOR
9	HSIP: SEWARD HIGHWAY ROCKFALL MITIGATION
0	KENAI AREA REPAIRS - NOV 2018 EQ PR

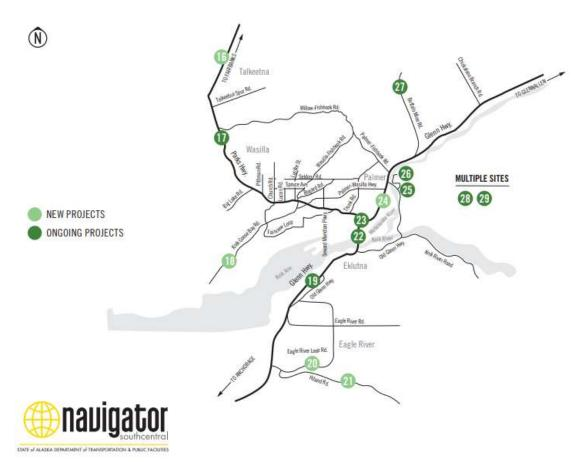


NEW PROJECTS

ONGOING PROJECTS

Central Region 2022 Construction

MAT-SU VALLEY



16	PARKS HIGHWAY BRIDGE REPLACEMENTS: MONTANA CREEK, SHEEP CREEK, and GOOSE CREEK
D	PARKS HIGHWAY MP 48.8 to 52.3 RECONSTRUCTION
18	KNIK GOOSE BAY ROAD, FAIRVIEW LOOP to PALMER-WASILLA HIGHWAY, PHASE I
19	GLENN HIGHWAY at MIRROR LAKE - NOV 2018 EQ PR
20	EAGLE RIVER LOOP PEDESTRIAN UNDERCROSSING - NOV 2018 EQ PR
21	AMATS: HILAND ROAD MP 0 to 3.2, PAVEMENT PRESERVATION
22	HSIP: GLENN HIGHWAY MEDIAN BARRIER, MP 30 to 34
23	GLENN HIGHWAY and PARKS HIGHWAY INTERCHANGE REPAIRS - NOV 2018 EQ PR
24	GLENN HIGHWAY, PARKS HIGHWAY to SOUTH INNER SPRINGER LOOP, PHASE II
25	FEMA: CLARK-WOLVERINE ROAD and HUNTLEY ROAD – NOV 2018 EQ PR
26	CLARK-WOLVERINE ROAD 00031 - NOV 2018 EQ PR
27	BUFFALO MINE ROAD 00118 - NOV 2018 EQ PR
28	GLENN HIGHWAY MP 40 to 68 - NOV 2018 EQ PR
29	MAT-SU AREA REPAIRS - NOV 2018 EQ PR

Seward Highway Safety Initiative

First Phase in 2024 Seward & Sterling Wye Seward & Girdwood Reconstruct MP 98-118 Remove AK Safety Corridor

Thank You.

Ryan Anderson Commissioner 907-465-3900 DOT.Commissioner@Alaska.gov

dot.alaska.gov • 511.alaska.gov • alaskanavigator.org



dot.alaska.gov/infrastructureact

Bear with us, there is more...



